UNITED STATES DEPARTMENT OF THE INTERIOR NATIONAL PARK SERVICE

### NATIONAL REGISTER OF HISTORIC PLACES INVENTORY -- NOMINATION FORM

		12231	1 22	24. J.	da L	The
FOR NPS U	SEONLY					
RECEIVED	AUG 4	1 198	30			
DATE ENTE	RED		<u> </u>		4	380

### SEE INSTRUCTIONS IN HOW TO COMPLETE NATIONAL REGISTER FORMS TYPE ALL ENTRIES -- COMPLETE APPLICABLE SECTIONS

# 1 NAME

HISTORIC

Riverbend

AND/OR COMMON

# 2 LOCATION

STREE	T &	NUM	RER
OTTEL		I A O I AI	DLI

	Lower Falls Road	(Highway 28)	NOT FOR PUBLICATION	
CITY, TOWN			CONGRESSIONAL DIST	RICT
	Kohler	VICINITY OF	Sixth	
STATE	Wisconsin	CODE 55	COUNTY Sheboygan	£995

# **3 CLASSIFICATION**

CATEGORY	OWNERSHIP	STATUS	PRESI	ENTUSE
DISTRICT	PUBLIC		AGRICULTURE	MUSEUM
XBUILDING(S)	X_PRIVATE	UNOCCUPIED	COMMERCIAL	PARK
STRUCTURE	вотн	WORK IN PROGRESS	EDUCATIONAL	XPRIVATE RESIDENCE
SITE	PUBLIC ACQUISITION	ACCESSIBLE	ENTERTAINMENT	RELIGIOUS
OBJECT	IN PROCESS	XYES: RESTRICTED	GOVERNMENT	SCIENTIFIC
	BEING CONSIDERED	YES: UNRESTRICTED	INDUSTRIAL	TRANSPORTATION
		NO	MILITARY	OTHER:

## **OWNER OF PROPERTY**

NAME

Estate of Mrs. John M. Kohler

STREET & NUMBER

Riverbend

CITY. TOWN Kohler	VICINITY OF	STATE Wisconsin 53044
5 LOCATION O	F LEGAL DESCRIPTION	
COURTHOUSE, REGISTRY OF DEEDS, ETC.	Sheboygan County Courthouse	
STREET & NUMBER		
	615 North Sixth Street	
CITY, TOWN		STATE
deservation of the stands	Sheboygan	Wisconsin 53081
<b>6 REPRESENTA</b>	TION IN EXISTING SURVE	YS
TITLE		
Wisconsin I	nventory of Historic Places	
DATE		
1975	FEDE	RAL X_STATECOUNTYLOCAL
DEPOSITORY FOR SURVEY RECORDS Sta	te Historical Society of Wiscons	

Madison

CITY, TOWN

Wisconsin 53706

### 7 DESCRIPTION

C	ONDITION	CHECK ONE	CHECK O	NE
EXCELLENT	DETERIORATED	X_UNALTERED	X.ORIGINAL S	ITE
XGOOD	RUINS	ALTERED	MOVED	DATE
FAIR	UNEXPOSED			

DESCRIBE THE PRESENT AND ORIGINAL (IF KNOWN) PHYSICAL APPEARANCE

#### General Description

Riverbend, the Kohler family estate, is located on a wooded site in a bend of the Sheboygan River west of the Village of Kohler in eastern Wisconsin. South of Lower Falls Road (State Highway 28), the landscaped grounds include the main house, greenhouse, a large chauffeur's cottage and garage, man-made stream, (lily pond, formal flower garden, vegetable gardens, polo field, rustic picnic pavilion, and well.

The Riverbend house is a long, curved two-story-plus-attic string of Tudor-style gableroofed units joined by a long Vermont slate shingle gable roof. The picturesque assemblage of brick wall surfaces is interspersed with octagonal towers and bays. Leaded-glass casement windows are trimmed with contrasting Bedford limestone, and grouped to provide vistas of the surrounding woodlands. Tall, simplified Tudor chimneys punctuate the lavender-and-blue roof. Entrances are recessed within limestone Tudor arches. The west end of the house extends to a greenhouse and toolshed, and across the drive to the twostory-plus-attic chauffeur's cottage and garage. The rear of the estate is broken up into a variety of stuccoed overhangs, downspouts, dormers, and buttresses.

The decorative interest of the interior of the house is invested in the use of warm, rich materials and handsome architectural features. Floors throughout are part of the decorative scheme: warm brown split-face granite slabs in the entry and hall to complement the cased oak beam ceiling; Moravian tile in the billiard room, dining room, and library as a more delicate blend with the ornamented plaster ceilings; and natural cork to suit the kitchen. Plain wall surfaces are contrasted with oak casings, millwork, and doors, varied with tile walls in the library and master bath. Madison sandstone is carved into corbels, acanthus leaves, scrolls, mutules, and grotesqueries on fireplaces, chimney breasts, and medallions. Bas reliefs over mantels in the library and game room relate to the themes and color schemes of those quarters. Original bronze chandeliers, wall sconces, torcheres (with isinglass shades), and decorative fire screens are still all in place. Furnishings designed especially for the house include simplified Jacobean furniture, crewel-work draperies, and needlework chairs; the seventeenth century Teniers tapestry hung in the stairs seems integral to that place. Leaded glass set with medallions opens the house to the grounds in the drawing room, sun porch, dining room, billiard room, and bedrooms.

The grounds have been landscaped in the English tradition to accentuate the natural features of the site on the Sheboygan River, using carefully-chosen vegetation and added picturesque elements. Immediately surrounding the house are an open bowling green circumscribed by the front drive, a wooded lily pond to the east of the house near the river bank, and a sunken formal garden enclosed by a Lannon stone wall. Within sight of the front door to the north a small stone bridge crosses a man-made stream. A rustic log picnic pavilion and well are located to the west of the drive to Lower Falls Road.

Adjoining the house to the west are the low tool shed and chauffeur's cottage and garage, all of brick and in the Tudor tradition. The glazed greenhouse to the east rear of the house is located convenient to the tool shed.

There are no known sites of archaeological importance on the property.

# 8. SIGNIFICANCE

PERIOD	ARCHEOLOGY-PREHISTORIC	EAS OF SIGNIFICANCE CH	X LANDSCAPE ARCHITECTURE	RELIGION
1400-1499 1500-1599 1600-1699 1700-1799 1800-1899	ARCHEOLOGY-HISTORIC AGRICULTURE X_ARCHITECTURE ART COMMERCE	CONSERVATION CONSERVATION ECONOMICS CONSERVATION CONSERVATION CONSERVATION CONSERVATION CONSERVATION CONSERVATION CONSERVATION CONSERVATION	LAW LITERATURE MILITARY MUSIC PHILOSOPHY	SCIENCE SCULPTURE SOCIAL/HUMANITARIAN THEATER ' TRANSPORTATION
X_1900-	COMMUNICATIONS	INDUSTRY INVENTION	POLITICS/GOVERNMENT	XOTHER (SPECIFY): Associa- tion with significant persons
SPECIFIC DAT	ES 1921-23 <sup>1</sup>	BUILDER/ARCH	HITECT Richard Philipp	; <sup>1</sup> Olmsted Brothers <sup>1</sup>

#### STATEMENT OF SIGNIFICANCE

Riverbend, the rambling, Tudor-inspired estate of industrialist and former governor Walter J. Kohler, is one of Wisconsin's outstanding private residences. Distinguished in the quality of its architectural design and interior decoration, the site is also significant for the landscape design of the world-renowned Olmsted firm of Brookline, Massachusetts

#### Architecture

Few large twentieth-century houses are designed and executed with the appreciation of quality and coloristic and textural possibilities of materials readily evident at Riverbend. Designed by architect Richard Philipp (1874-1957) of the Milwaukee firm of Brust & Philipp, the house was several years in design and construction (1920-23) and several more in conception. Philip and patron Walter Kohler traveled together to Europe in 1914 to study industrial communities in England and Germany before planning the company village of Kohler in eastern Wisconsin. Then, and during study trips at the turn of the century, Philipp gained a first-hand exposure to architecture abroad. An added boon to Philipp's training was a ten-year apprenticeship with prominent Wisconsin architects Ferry & Clas following graduation from a Milwaukee high school. In 1906, Philipp formed a partnership with Peter Brust which was to last until 1927, after which Philipp continued to practice alone. Designs by Philipp or the firm include the Sensenbrenner House (1927) in Appleton, a half-timbered manor; the American Lace Paper Company factory, the Marshall & Isley Bank (1911), the A. F. Gallun Residence (1914), the Walter Kasten Residence (1908), and the William F. Luick Residence (1922-23), all in Milwaukee. The last three works are included in Milwaukee's premier residential National Register Historic Districts.

A simple list of the rooms included or the materials employed in the construction of Riverbend attests to the calibre of the residence (see DESCRIPTION). Yet, it is the talent of the architect which is transcendent at Riverbend; his plan is orderly without being static, the exterior picturesque without being **overdone**, and the interior rich without being pretentious. The extension of the residence itself into service structures and servants' quarters is both vaguely historical and efficient.

<sup>1</sup>Richard W. Perrin, <u>The Architecture of Wisconsin</u>, State Historical Society of Wisconsin, 2 1967, p. 109. Jbid.

John G. Gregory, History of Milwaukee, Vol. 4, Clarke Publishing Company, 1931, p. 242.

9 MAJOR BIBLIO	<b>GRAPHICAL REF</b>	ERENCES	NER	M SIGNERON
Perrin, Richard W.	E., The Architectu	re of Wisconsin,	, State Historica	1 Society of
Wisconsin, 1967 Williams, Henry L.	/. . and Ottalie K., <u>Gr</u>	eat Houses of Am	nerica, G. P. Put	nam's Sons,
New York, 1966.		ACREAGE NOT		
	2000 A 100 A 10	ITTI NOT VI		
	and the second s	UIM NUL VI	KHLU	
<b>10 GEOGRAPHICA</b>			01 - 1	P-11-
ACREAGE OF NOMINATED P	ROPERTY 20	Quadrangle 1 Ouadrangle 3	name: Sheboygan scale: 1:24000	Falls
UTM REFERENCES	8,0 14,8 4,2 1,2,0			
B 1,6 4 3,6 4		C 1.6 4	4 3 6 7 1 0 4,8 ASTING NORT	4,1 4,9,0
$\begin{array}{c c} zone & easting \\ D & 1,6 & 4 & 3,6 & 3_1 \\ \end{array}$	NORTHING 3,0 4,8 4,1 7,5,0	ZONE EA E 1,6 4	316 1110 418	
VERBAL BOUNDARY D				
of paving of State	nter of State Highwa e Highway 28 with we ine of Government Lo	st line of Gover	rnment Lot 2, the	n south 0°23'
LIST ALL STATES	AND COUNTIES FOR PROPE	ERTIES OVERLAPPING	STATE OR COUNTY BO	UNDARIES
STATE	CODE	COUNTY		CODE
STATE	CODE	COUNTY	The Martin Martin	CODE
NAME/TITLE Marie Koh ORGANIZATION	ler Cabot	<u></u>	DATE Novembe	er, 1979
STREET & NUMBER 2722 Nort	h Farwell Avenue		TELEPHONE (414)	964-9978
city or town Milwaukee			STATE Wiscons	sin 53211
<b>12 STATE HISTOR</b>	C PRESERVATI	ON OFFICER	CERTIFICATIO	)N
	EVALUATED SIGNIFICANCE			
NATIONAL		ГАТЕ <u>Х</u>	LOCAL	
hereby nominate this proper	oric Preservation Officer for th rty for inclusion in the Nation orth by the National Park Servi ION OFFICER SIGNATURE	al Register and certify t	that it has been evaluated	
TITLE Director, St	tate Historical Soci	ety of Wisconsir	DATE 5	12/80
W. Ray	THIS PROPERTY IS INCLUD	ED IN THE NATIONAL	REGISTER	14/00
ATTEST: Linda		elland L	DATE /2	-4-50

Form No. 10-300a (Kev. 10-74)

### UNITED STATES DEPARTMENT OF THE INTERIOR NATIONAL PARK SERVICE

### NATIONAL REGISTER OF HISTORIC PLACES INVENTORY -- NOMINATION FORM

Treine Konter	Riverbend,	Kohler.	Wis.
---------------	------------	---------	------

CONTINUATION SHEET

ITEM NUMBER 8 PAGE 1

Significance (continued)

#### Landscape Architecture

The Olmsted Brothers of Brookline, Massachusetts, whom Walter Kohler also commissioned to plan the Village of Kohler, further enhanced the house and the setting with their romantic design. Continuing in the tradition of its brilliant founder, Frederick Law Olmsted, the Olmsted Brothers office (so-named from 1898 on) was engaged in a number of prominent commissions in the early decades of the twentieth century. Headed by John Charles Olmsted and Frederick Law Olmsted, Jr., nephew and son of the founder, the Olmsted Brothers' works included Boston's Franklin Park, Arnold Arboretum, and Riverway, and the great mall in Washington, D. C. Frederick Law, Jr. was principle of the firm and "the outstanding practitioner of his time."<sup>4</sup> Percival Gallagher and Edward Clark Whiting, "two of the professions's most skillful designers,"<sup>5</sup> were chiefly responsible for the level of distinction reached by the Olmsted office in the design of country places. Although the specific designer of the Riverbend plan is unknown, the long curving drive, bowling green, and gardens are characteristic of the most celebrated Olmsted designs of the time. The course of the drive winds past the picturesque inclusions of well, picnic pavilion, stone bridge, running stream, and chauffeur's cottage, offering views of the bends of the river and house in between. The enclosure of the long axis of the house within the shaded lily pond, garden, and green adds intimacy to the scale. The owners hope to replace vegetation lost through Dutch Elm Disease to restore more of the sense of refuge to the site.

The Riverbend estate has been the subject of major essays in Henry and Ottalie Williams's Great Houses of America (G. B. Putnam's Sons, 1966) and Richard W. Perrin's <u>The</u> Architecture of Wisconsin, State Historical Society of Wisconsin, 1967.

#### Association with Significant Persons

The estate of Riverside is a fitting home for the Kohlers, one of Wisconsin's most prestigious families. The builder of Riverbend, Walter Kohler, Sr., was also the creator of the community of Kohler, a model industrial village built in the 1920s.<sup>6</sup> Walter Kohler, Sr. (1875-1940) was the son of the founder of the Kohler industries and as a conservative Republican, became a major rival of Progressive Republican Robert M. LaFollette. Kohler was elected to the governorship in 1929 despite the

<sup>4</sup>Norman T. Newman, <u>Design on the Land</u>, Belknap Press, Harvard University Press, Cambridge, MA, 1974, p. 390. <sup>5</sup><u>Ibid</u>., p. 429.

FOR NPS US	ONLY	New Section		
RECEIVED	AUG 4	1980		
DATE ENTER	ED	DEC	4	1000

FHR-8-300A (11/78) UNITED STATES DEPARTMENT OF THE INTERIOR HERITAGE CONSERVATION AND RECREATION SERVICE

### NATIONAL REGISTER OF HISTORIC PLACES INVENTORY -- NOMINATION FORM

Riverbend, Kohler, Wis.

CONTINUATION SHEET

See ITEM NUMBER below PAGE 2

8. active opposition of the Progressive wing of his own party.<sup>7</sup> Likewise, Walter Kohler, Jr. (1904-1976), whose lifelong home was the Riverbend estate built by his father, was a governor of Wisconsin, serving three terms between 1951 and 1957,<sup>8</sup> and became prominent in national as well as state politics.

<sup>6</sup>For the Kohler planned community, see Arnold R. Alanen and Thomas J. Peltin, "Kohler, Wisconsin: Planning and Paternalism in a Model Industrial Village", Journal of the American Institute of Planners, 44, (1978), p. 145-159.

<sup>7</sup><u>Dictionary of Wisconsin Biography</u>, p. 212; <u>Dictionary of American Biography</u>, Supplement 2, p. 366-367.

<sup>8</sup><u>Milwaukee Journal</u>, November 18, 1951; <u>New York Times</u>, May 6, 1973.

11. FORM PREPARED BY

Diane H. Filipowicz, Architectural Historian, Historic Preservation Division

State Historical Society of Wisconsin

816 State Street

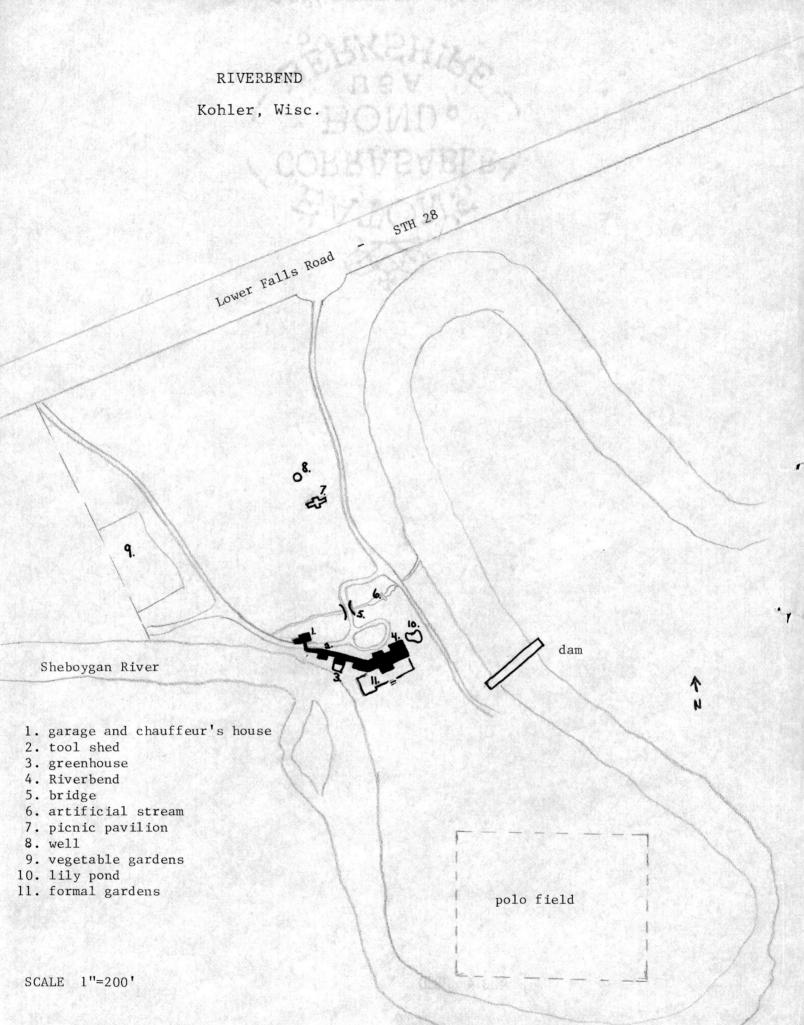
Madison


608/262**-**2970

March 1980

Wisconsin 53706

FOR HCRS USE ONLY RECEIVED AUG 4 1980 DATE ENTERED

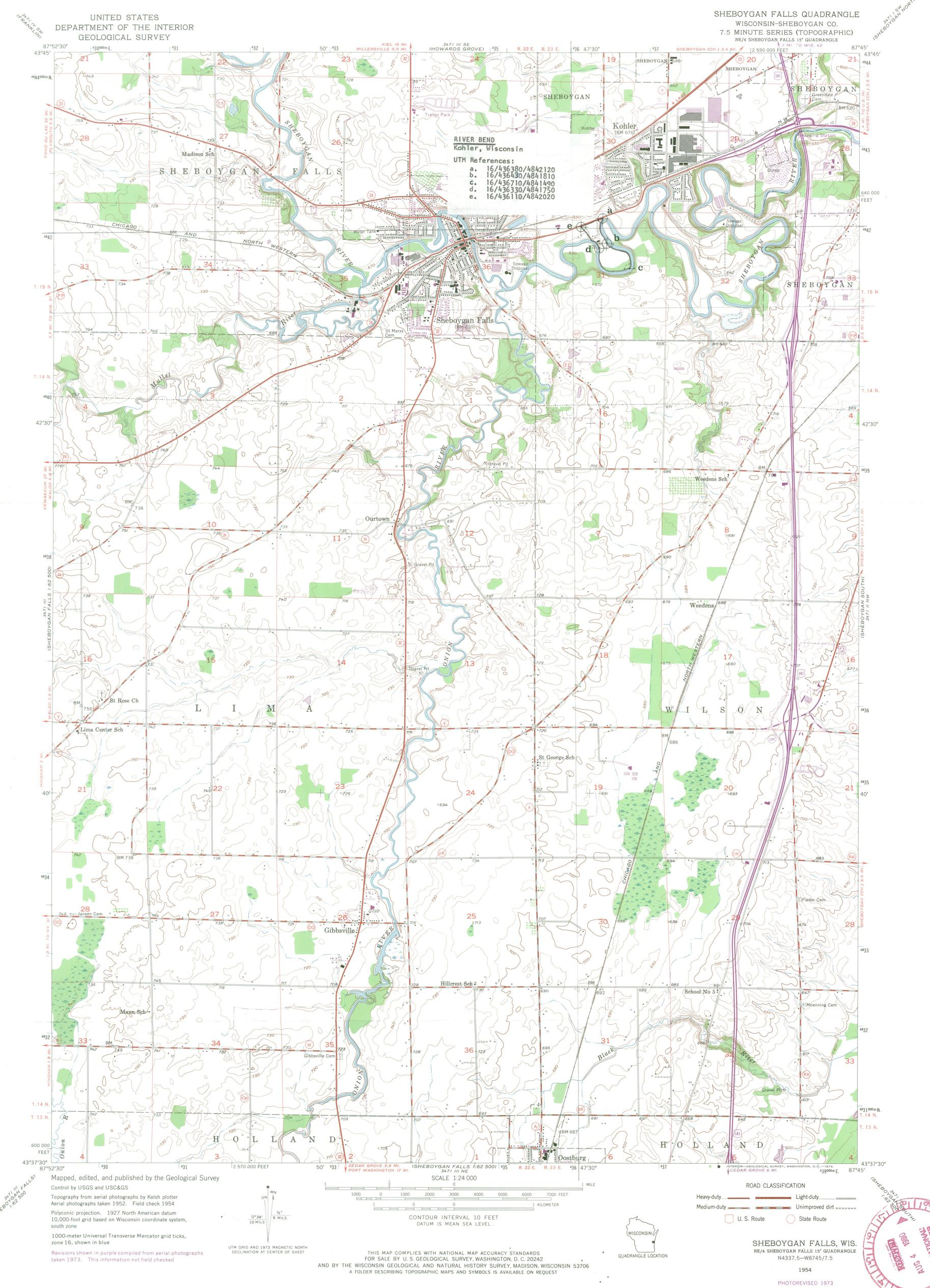




	roperty Riverbend
	tate WI. Shebayan Working Number 8/4/80/2016
CONTROI	Photos Maps
HISTORIAN	· · · · · · · · · · · · · · · · · · ·
URAL HISTORIAN	acre ustating Walter Kohler, 52 ARCHITE
archited	sisting addined to tandscaped by low
ARCHEÓLOGIST	and mand that developed as a mon nned industrial community in the of a for clanfication good them accept.
A	
OTHER	
OTHER	10+27-80
OTHER	
OTHER HAER Inventory	
OTHER HAER	
OTHER HAER Inventory Review	10.27.80
OTHER HAER Inventory Review	10.27.80
OTHER HAER Inventory Review	10.27.80
OTHER HAER Inventory Review /IEW UNIT CHIEF	10.27.80
OTHER HAER Inventory Review /IEW UNIT CHIER	10.27.80
OTHER HAER Inventory Review /IEW UNIT CHIEF	10.27.80
OTHER  HAER Inventory Review /IEW UNIT CHIEF BRANCH CHIEF	10.27.80
OTHER  HAER Inventory Review /IEW UNIT CHIEF BRANCH CHIEF	10.27.80
OTHER  HAER Inventory Review /IEW UNIT CHIEF BRANCH CHIEF	10.27.80
OTHER <pre>     HAER     Inventory     Review </pre> /IEW UNIT CHIEF  BRANCH CHIEF   KEEPER	10.27.80



RIVERBEND, Lower Falls Road, Kohler, Sheboygan <sup>C</sup>ounty, WI. Photo by <sup>D</sup>iane H. Filipowicz, March, 1980. Neg. at <sup>W</sup>isc. Hist. Society. View from northwest. Photo # lof 1. DEC 4 1980 AUG 4 1980



PHOTOREVISED 1973

.

	DEPARTMENT			
HERITAGE CO	NSERVATION	AND RECF	EATION	SERVICE

### TELEPHONE REPORT

TIME OF CALL 11 OU PM

1. CALL TO: TROM (Neme)

2. ADDRESS (Tel. No. if needed)

Draw Filoponicz

Shpo's WI

. SUBJECT, PROJECT NO., ETC.

Runer bead

4. DETAILS OF DISCUSSION Boundary Justification: The entire 20-acre estate is perny nominated be cause g landscaping. Clarified V.B. d. Vo be sent Mote: Kohlen industries is a plumbing equipment manufactures. Non for entire Hown is coming up. Kohlen under Sned un 205 after English country industrial Jour.

PERSON PLACING/RECEIVING CALL land Atch. Nest FHR\_8\_22

### ENTRIES IN THE NATIONAL REGISTER

STATE WISCONSIN

Date Entered DEC 4 1980

Name

Location

Riverbend

Elderwood

Kohler Sheboygan County

Glendale Milwaukee County

Also Notified

Honorable Gaylord Nelson

Honorable William Proxmire Honorable Thomas Petri Honorable Henry S. Reuss

State Historic Preservation Officer Mr. Richard A. Erney Director State Historical Society of Wisconsin 816 State Street Madison, Wisconsin 53706

NR

Byers/bjr/1/6/81

For further information, please call the National Register at (202)343-6401.